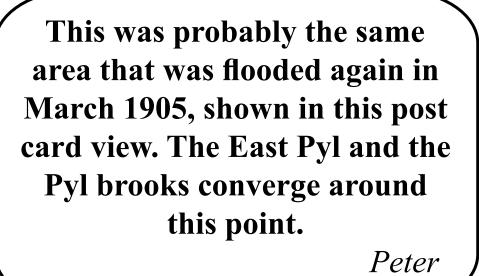


WEATHER




This was just the latest flood to affect Lower Morden. In June 1903 the Wimbledon Urban **District Council Surveyor, Mr Cooper, took this photograph** of the flooded meadows along **Grand Drive.** Cyril

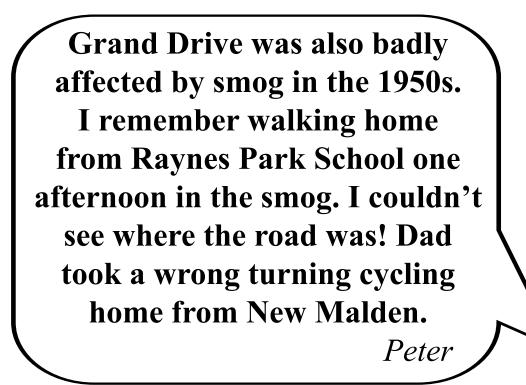
In August 1981 heavy rain swelled the normally tranquil East Pyl brook, which was blocked by debris. It soon overflowed its banks, causing a flash flood which devastated Hatfeild School. Peter



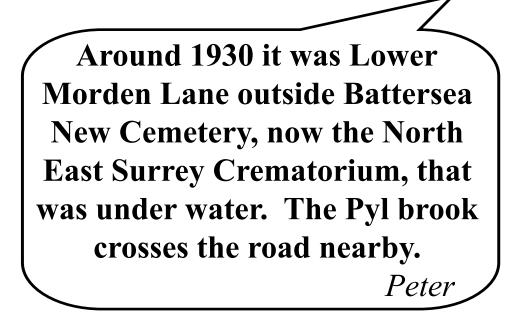













downloaded from http://www.bbc.co.uk/news/uk-england-london-20615186 Jan 2017

One day the smog was so bad that I couldn't find my way home from my friend's house in Shaldon Drive to my house in **Cardinal Avenue!** We had travelled home from work together. Mavis

Storm damage in Morden Road 1987



The 'Great Hurricane' of 16



Fallen tree in Churston Drive,

October 1987 brought many old trees down across the Borough, blocking roads. I was supposed to be driving to Dorking next morning, but my road was blocked at both ends! Other trees have fallen in more recent storms. Peter

Please share your memories. There are plenty of blank speech bubbles!

We are grateful to Merton Historical Society for permission to use photos by David Roe, Bill Rudd and Michael Taylor, to Merton Library & Heritage Services for permission to display images from their Merton Memories website, and to the Wimbledon Society Museum for the 1903 flood photograph.